

#### **Appendix B**

Walking Audit Presentation









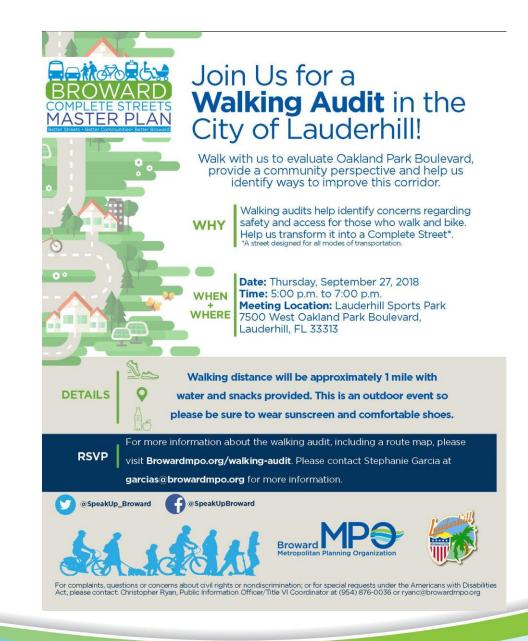
**City of Lauderhill** 

Oakland Park Boulevard from University Drive to Inverrary Boulevard/NW 56th Avenue

September 27, 2018

#### **Agenda**

- Introduction
- Brief presentation
- Walking audit
- Group discussion





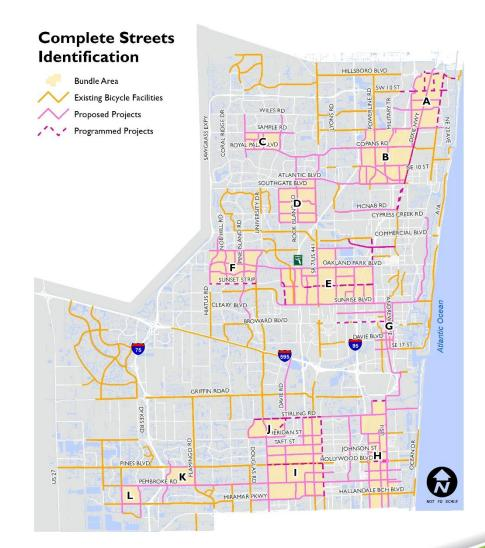
#### Purpose

- Experiential hands-on exercise that evaluates the walking environment.
  - Identify pedestrian (and bicyclist) issues such as safety, access, connectivity, comfort, and convenience.
  - Identify potential alternatives or solutions such as engineering treatments, policy changes, or education and enforcement measures.



#### **Complete Streets Master Plan**

- Intended to guide future investment in Complete Streets improvements by developing a prioritized list of projects based on technical, data-driven analysis, including access to transit
- Help inform the scoping of key projects that will be incorporated into the Work Program





# Oakland Park Boulevard from University Drive to Inverrary Boulevard/NW 56<sup>th</sup> Avenue

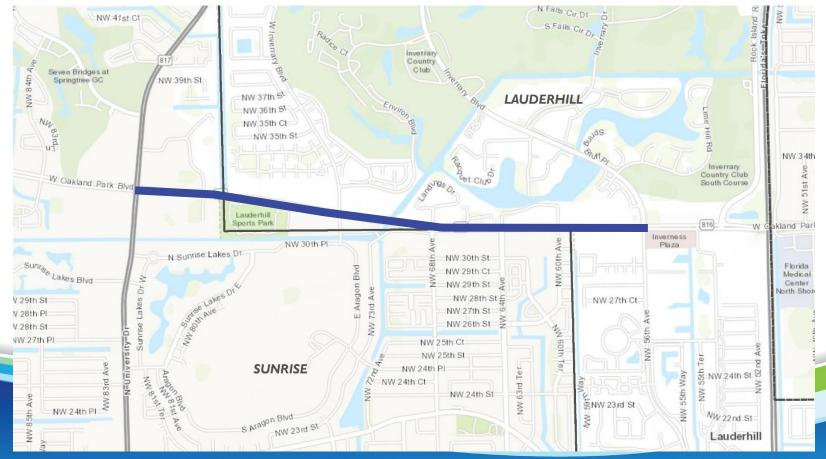
 Enhanced Bus Corridor, Buffered Bicycle Lanes, Wider Pedestrian Zones (Sidewalks and Furnishing Zone)

Length: ~1.8 miles

2017 AADT: ~39,500

45 miles per hour6-Lane Divided Roadway

**Sidewalk** Facilities



























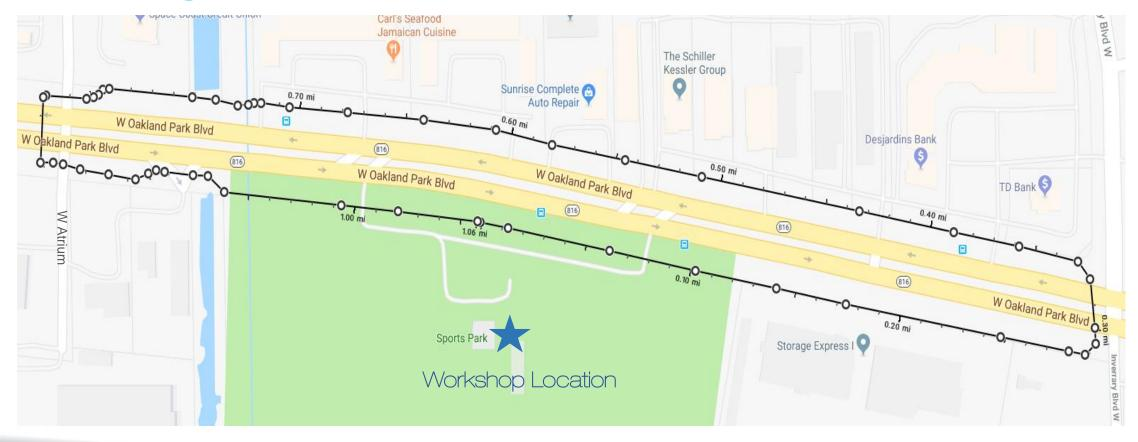




- Organize into 2-4 groups
- Group sizes can range from 5-10 people
- Group leaders will be responsible for leading the discussion and enter feedback and data
- Participants are encouraged to take notes and photos

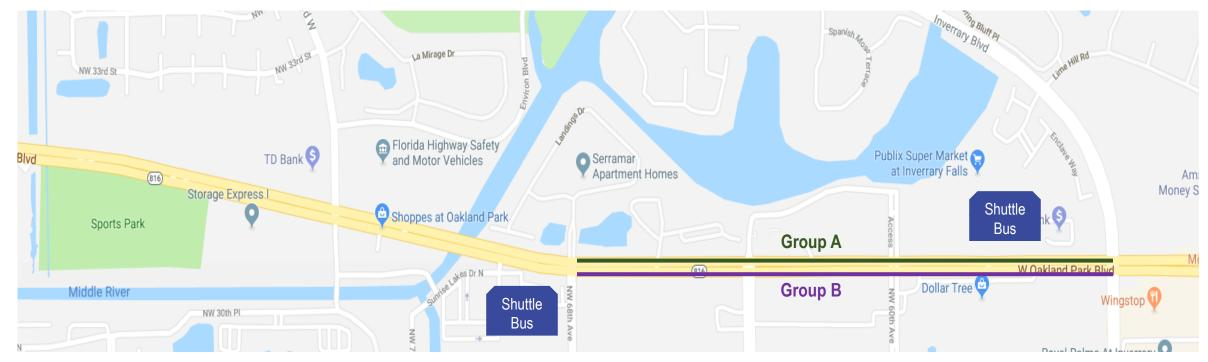






Route 1





Route 2 – Group A and Group B



#### **Group Discussion**

- Conclusion of the walking audit
- Aerial map of the corridor
- Quickly summarize and look at the data







#### **Contact Us**

**Stephanie Garcia** 

**Broward MPO** 

garcias@browardmpo.org

**Stewart Robertson** 

Kimley-Horn and Associates

stewart.robertson@kimley-horn.com