

Partners in Implementing a Complete Streets Vision


November 9, 2017








Managing Congestion....







Complete Streets in Broward: The Beginning

- Transformation 2035 Long-Range Transportation Plan (December 2009)
 - Focus on moving people, not cars
 - Allocated large portion of funding to transit and bicycle/pedestrian projects
 - Produced a prioritized list of bicycle/pedestrian projects for the region

Foundation for our Complete Streets Initiative





Why create Complete Streets?

- Proven Benefits
 - Safety
 - Health and happiness
 - Equity
 - Sustainability
 - Economics
 - Sense of community

Context Sensitive – Different design treatments for different types of roads and environments

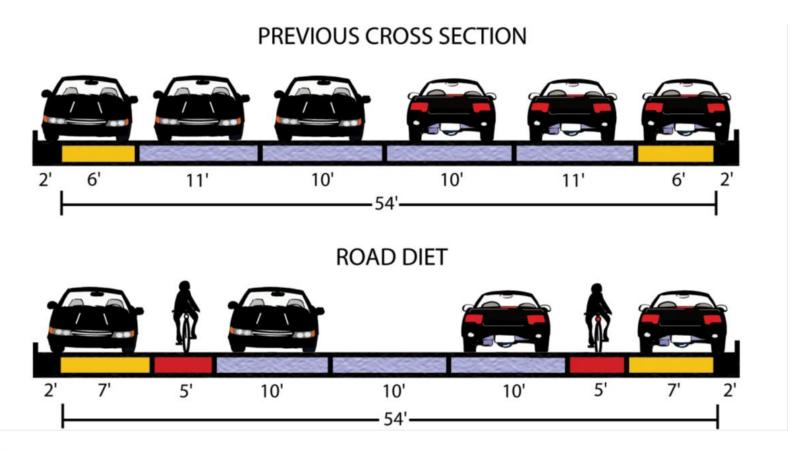








Edgewater Drive





77 net new businesses & 560 new jobs since 2008







Complete Streets – Now what?

- Education and Training
 - Broward Complete Streets Initiative
- Develop a Process How do we go from planning to actual "projects"?
 - Mobility Program
- Establish Partnerships
 - Jurisdictional owners











Complete Streets Initiative

"to provide the necessary tools (education and training) to our local governments in implementing Complete Streets in their respective communities"

- Policy & Planning Framework Models
- Multi-Modal Level of Service (MMLOS) tool
- Technical resources and Technical Assistance
- Community Engagement events
- Performance Evaluation tool kit
- Training Safe Streets Summit
- Presentations









Complete Streets Initiative



- Noteworthy Practice
 - 2014,2015 and 2016 State Certifications
 - 2015 Federal Certification
- T4 America
 - Innovative MPO
 - Case Study
- Florida APA
 - Award of Merit (Safe Streets Summit)
- Presentations
 - AMPO, NARC, American Public Health Association (APHA), FDOT Design Expo







Process - Mobility Program

- 1. MPO provides FDOT a prioritized list of projects
- 2. FDOT reviews projects for feasibility and determines costs
- 3. Meet with local partners to:
 - Establish clear roles and responsibilities
 - develop a refined concept
- 4. Political and community vetting.
- Project gets incorporated into the FDOT Work Program and MPO Transportation Improvement Program for funding
- 6. FDOT designs and constructs the project!









Complete Streets – Comprehensive approach

- 2045 Long Range Transportation Plan
 - Larger Capital Investment Projects
- Complete Streets Master Plan
 - Regional Corridors
- Complete Streets and Localized Initiative Program (CSLIP)
 - Local projects feed into regional corridors
- Bicycle/Pedestrian Safety Action Plan (BPSAP)
 - Institutional/Policy recommendations





PARTNERS IN IMPLEMENTING A COMPLETE STREETS VISION





FDOT COMPLETE STREETS POLICY



15 years ago - "Context

2014 - Complete Stre

"Context-sensitive system of (

"Considers local land develop

"Coordinate with local partners"

rida Department of Transportation

605 Suwannee Street Tallahassee, FL 32399-0450

ANANTH PRASAD, P.E. SECRETARY

Effective: September 17, 2014 Office: Design Director Topic No.: 000-625-017-a

COMPLETE STREETS

ment of Transportation to implement a policy that promotes ment or transportation to implement a policy trial profitoles aconomic development in Florida. To implement this policy. aly plan, design, construct, reconstruct and operate a contextlete Streets." While maintaining safety and mobility. ve the transportation needs of transportation system users of

The Department specifically recognizes Complete Streets are context-sensitive and The Department specifically recognizes Complete Streets are context-sensitive and including form. The Department will coordinate with local governments, Metropolitan anancies and the public as needed to provide FDOT and BROWARD M PARTNERS IN IMPLEMENT SISTEMS Transportation agencies and the public, as needed to provide the Strategic Intermodal organizations, transportation agencies and the public, as needed to provide A COMPLETE STREETS VISION New AND THE STREETS VISION NEW AND TH

Freight handlers

FDOT District Four






COMPLETE STREETS IMPLEMENTATION



- 2015 Complete Street Implementation Plan
- Modifications to FDOT Key Documents / Manuals








FDOT Design Manual (FDM)

- Implementation: January 2018
- Replaces FDOT's Plans Preparation Manual & Design Standards
- Context Based Design











What are the FDOT Context Classifications?



C3C-Suburban

Commercial

C4-Urban General

C3R-Suburban Residential



C2-Rural

C1-Natural



C2T-Rural Town

C6-Urban Core

C5-Urban Center

Broward MPO Complete Streets Program & mobility projects



How do we go from a new "program" to actual "projects"?

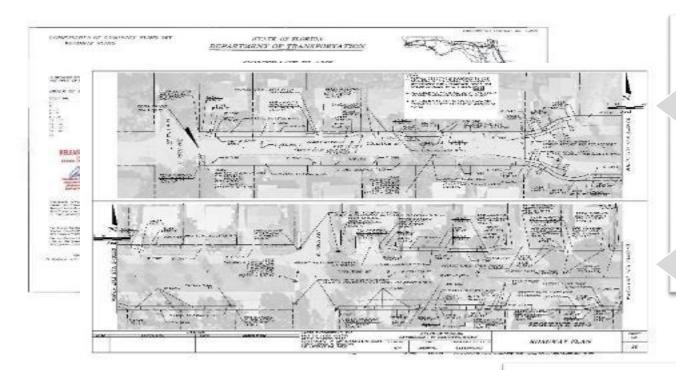
- 1. MPO provides FDOT a prioritized list of projects
- 2. FDOT reviews projects for feasibility and determines costs
- 3. Meet with local partners to establish roles and develop a refined concept
- 4. Community vetting
- 5. Project gets incorporated into the FDOT Work Program and MPO Transportation Improvement Program for funding
- 6. FDOT designs and constructs the project!

FDOT is the MPO's "Production Machine"









-. JOBILITY PRO

37 Projects 13 Municipalities

Complete project examples







Hollywood Boulevard














SR A1A (Hollywood)









Lane Elimination Projects

- Complete Streets Implementation tool
- Introduce or improve bicycle/pedestrian/transit features
- Statewide Lane Elimination Guidance
- FDOT coordinates with local government "applicant"
- Support Local Government & Community Visions
 - Provide opportunities for aesthetic features
 - Provide opportunities for on-street parking
- Implementation
 - Incorporate in 3R projects (restriping)
 - Through Broward MPO Complete Streets / Local Initiatives Program
- Includes multi-displinary FDOT reviews







SR A1A (FT. LAUDERDALE)







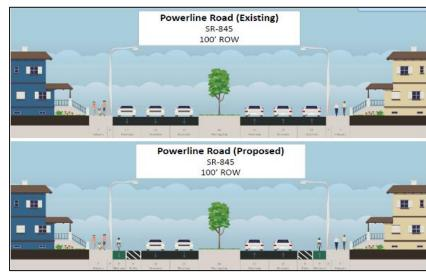




Powerline Road Sunrise Blvd to NW 29th St (6L to 4L)







AFTER





Complete Streets – The Transformation

Broward County's Complete Streets Team





Broward Complete Streets Team



 Created 2012 -- extension of the Broward MPO and Urban Health Partnerships (UHP) Complete Streets Efforts

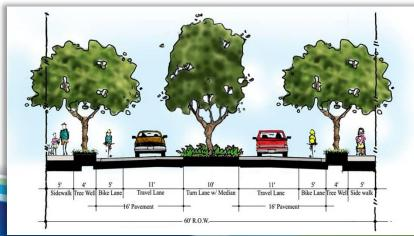


Revised Comprehensive Plan and Design Standards



- Encourages context sensitive design
- Elevates importance of bicycle, pedestrian and transit modes
- Allows narrower lane widths to reduce speeds
- Allows physical design elements to dictate posted speeds
- Requires protective features for pedestrians and cyclists












Implement FHWA/FDOT/NACTO bicycle and pedestrian safety practices







Encourage innovation and collaboration













Help create livability and "places"







Preserve and integrate the natural environment









Enhance access and safety for greenways





Promote bicycle safety technologies



New Bicycle Detection System Being Tested In Weston

BY STACEY BOMSER

ith nearly 50 miles of paved bike lanes, it's obvious that Weston is a bicycle friendly community. It was designated as such by The League of American Bicyclists. So, it's not surprising that the Broward County Traffic Engineering Division selected Weston as one of the cities in which to test a

new enhanced bicycle detection system.

"Weston has a very comprehensive bike lame network, and we have a very good working relationship with City staff, so we thought Weston would be a good place to undertake this kind of pilot program," states Scott Brunner, P.E., Broward Traffic Engineering Department Director.

Currently, the enhanced bike detection system has been installed at two Weston intersections along Saddle Club Road, at Royal Palm Boulevard/Glades Parkway (all directions) and at Indian Trace (north and south directions only). Brunner says they are looking at several other potential intersections in Weston, and will decide where to go next based on what they observe at the two Saddle Club intersections.

Brunner says the purpose of this pilot program is three-fold: to evaluate the capabilities

cifically rego both designs traffic lanes; to seeing bic to test signal across an in

of the enhan

Motorists and cyclists need to pay attention to the new signals. "The bike signal indication is literally an illuminated stick-figure version of a bicycle symbol, as opposed to an illuminated circle or arrow," explains Brunner.

During the initial phase of this pilot program, Brunner says the bicycle signals

will operate concurrently with the adjacent vehicle signal indications. "In other words, when the adjacent through vehicle lanes get the green, the adjacent bike lane will also get the green at the same time."

After the preliminary test period, which should last several months, Brunner says they may slowly start introducing special phasing for the bike lanes where bicyclists may get an advance green light for several seconds before the adjacent vehicle lanes get the green. "If everything goes according to plan, we may even be able to work with the City to define certain hours on the weekend where bikes have a little more priority."

Although this f dramatic, Brunne motorists and cya the community ge signals, and we c are operating tec to introduce more cycling safer for e step in a much la

and efficiency of the bicycle mode throughout d County as a whole."










Promote nighttime safety technologies





Promote transit technologies





TECHNICAL RESOURCES:

Design Guidance On New Streets & Retrofitting Existing Streets





Approved by the MPO Board July 12, of 2012

Jempifere Goomer City
Com Assistant September 2014 Vices Director





TECHNICAL ASSISTANCE:

Transportation Corridor Study









TECHNICAL ASSISTANCE:

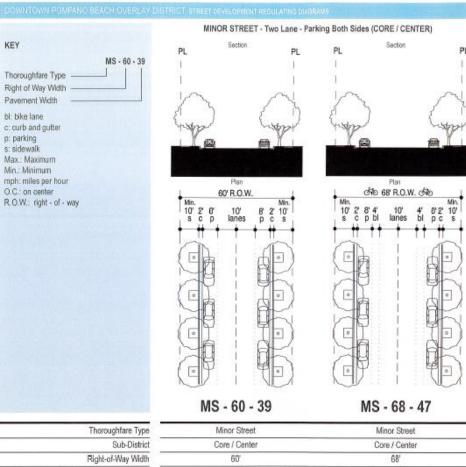







TECHNICAL RESOURCES:

Complete Streets Implementation in the Downtown Pompano Beach Overlay District











COMMUNITY ENGAGEMENT OPPORTUNITIES:



Community Engagement Event Let's Go Biking!









Organized by the MPO to promote the use of Broward's bicycle facilities, bicycle safety, and the health benefits of active transportation.





PROJECT PARTNERS:

- **Education Corridor:** Dr. MLK Jr. Blvd.
 - ➤ Pompano Beach, Coconut Creek, Coral Springs, Margate
- > Dr. MLK Jr. Blvd: Context Sensitive Corridor
- > TIGER Grant: Funding for Dr. MLK Jr. Blvd
- **Dixie and Atlantic:** Roadway Transfer





INCREASE

Pedestrian and bicycle connectivity
Celebrating



INCREASE

East/West Connections

Opportunities



Community Input & Support



MPO assists us with Grants through training such as CSLIP and other mobility projects & provides direction for community outreach

Our City holds open houses that are advertised through flyers & mailed invitations Introduce the Community to the project, explaining impacts as well as improvements



Program Ready

Report back to the City Commission in the form of a Resolution during a public hearing from the community making any necessary modifications





Sample of Open House Notification

PUBLIC INFORMATION OPEN HOUSE

Broward County Metropolitan Planning Organization's 2017-2019 Proposed Sidewalk/Bicycle Improvements

When: Thursday, July 16, 2015

Where: Emma Lou Olson Civic Center - 1801 NE 6th Street

Time: 5:00 pm to 7:00 pm

Description: The City of Pompano Beach is hosting an open house to review and discuss Broward County Metropolitan Planning Organization's (MPO) proposed sidewalk and bike lane improvement projects in Pompano Beach. The projects will be will be funded by the MPO. The proposed projects will be designed and built between 2017-2019.

A map and description of the proposed projects is on the reverse side of this invitation.

If you have questions about this public information open house, or if you can not attend the public information open house and would like to make comments, please contact:

City of Pompano Beach

Development Services Department, Attn: Karen Friedman

100 West Atlantic Blvd. Pompano Beach, FL 33060 Phone number: 954-545-7792

Email: Karen.Friedman@copbfl.com











Sample of Open House Presentations







Comments SE and Street

- Doesn't want sidewalk;
- Prefer sidewalks anonly one side
- Also want traffic calming - prefer traffic circles
Aconcern over trees

- Good for children, walkers, - Check area 6/w ~ 13" is "Are is see if add't declication would be required to align the street - Consider bile lone on one side is sidewalk

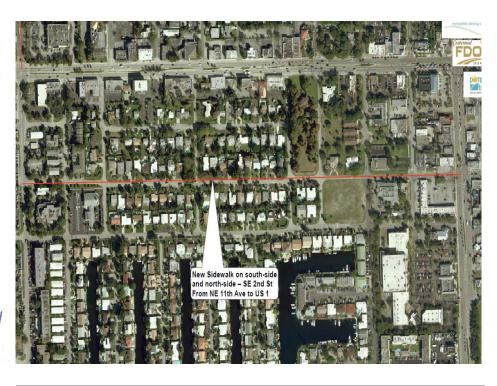
- Supporture of side worlder

A Drainage issues on this vacducy, possibly

caused by nesur facing

- less grass/laun maintenencai

· Likes side welles concern for trees



Comment: Several abutting property owners attended the meeting. Property owners expressed concern over existing flooding issues and that they prefer the city to address flooding. Further they prefer city invest in traffic calming mechanisms.



Sample Resolution for Vetted Projects

RESOLUTION NO. 2015 - 54

CITY OF POMPANO BEACH

BROWARD METROPOLITAN PLANNING ORGANIZATION'S 2017-2019 MOBILITY PROJECTS PLAN FOR THE CITY; PROVIDING AN EFFECTIVE DATE.

WHEREAS, the Broward Metropolitan Planning Organization (MPO) 2017-2019 Complete Streets initiative has identified mobility projects, six of which are fully or partially within the City of Pompano Beach; and

WHEREAS, the City Commission believes the proposed projects are in the best interest of the citizens of Pompano Beach; now, therefore,

BE IT RESOLVED BY THE CITY COMMISSION OF THE CITY OF POMPANO BEACH, FLORIDA:

SECTION 1. That the City of Pompano Beach supports and endorses the six mobility projects fully or partially within the City of Pompano Beach, as is more fully set forth in Exhibit "A" attached hereto and made a part of this Resolution.

The City Clerk is hereby directed to transmit copies of this Resolution to the Broward MPO.

This Resolution shall become effective upon passage.

PASSED AND ADOPTED this 10th day of November . 2015.

LAMAR FISHER, MAYOR

ATTEST:

1:reso/2015-485

Iq Note: MPO doesn't pay for relocation

















Culture Change



Community Support



Complete Streets ≠ Anti-Car



Tough decisions







Results

- Broward MPO's Complete Streets Initiative
 - Partner successes
- Broward MPO's Mobility Program
 - Over \$283 Million in Bicycle & Pedestrian improvements programmed for the next five years
 - 118 projects
- First Phase (Construction FY 2015)
 - 48 projects
 - \$15 million
- Allows Roadway Owners Flexibility to reallocate dollars to other projects









LIFE IS LIKE RIDING A BIKE

to keep your balance - you must keep moving

